Coastal Resilience Master Plan Phase II Local Government Engagement Meeting

DCR Office of Resilience Planning June 26, 2024



Today's Objectives

- 1. Provide an overview of the upcoming Coastal Resilience Master Plan (CRMP) Phase II and associated products and tools.
- 2. Get your feedback to help ensure the Phase II products and tools are accessible and useful.
- Understand your priorities for addressing flood hazards and impacts in the region.
- 4. Ensure DCR has accurate information about your projects and initiatives to address flooding to include in the plan.



Today's Agenda (2 hours)

- Introductions
- CRMP Phase II Flood Hazards and Impacts Products
 - Presentation, Q&A
 - Facilitated discussion to gather input and feedback
- CRMP Phase II Projects, Initiatives and Funding Products
 - Presentation, Q&A
 - Facilitated discussion to gather input and feedback
- More Opportunities to be Involved



Why Your Participation Matters

The CRMP Phase II applies to each locality in the eight easternmost PDCs; it covers all types of flooding, not just coastal.

Participating in the CRMP Phase II provides an opportunity to:

- Showcase your locality's resilience priorities and accomplishments in an adopted state plan.
- Provide additional evidence to justify projects when applying for grant and loan funding opportunities.
- Help create an accurate record of flood resilience funding needs.
- Gain enrichment through regional collaboration and knowledge sharing.



Introductions of Locality Members

Tell us your:

- Name
- Locality
- Role
- What primary flooding challenges does your locality face?



Overview of Phase II of the CRMP



Office of Resilience Planning

Developing State Plans

- Coastal Resilience Master Plan
- Virginia Flood Protection Master Plan

Coordinating Action

- Annual Flood Preparedness Coordination Meeting
- Technical Advisory Committees

Supplying Data and Information

Coastal Resilience Web Explorer and Open Data

Conducting Outreach and Engagement



What is the Coastal Resilience Master Plan?

A place-specific resource for mitigating severe and repetitive flooding.

For use by state leaders, PDCs, local governments, and other flood resilience partners and stakeholders, including tribal governments.

Phase I was published in 2021.

The Phase II (updated) plan is due December 2024.

Elements:

- 1. Flood Hazard Exposure Model
- 2. Flood Hazard Impact Assessment
- 3. Planned Resilience Actions
- 4. Financial Needs for Flood Resilience
- 5. Recommendations for Future Planning

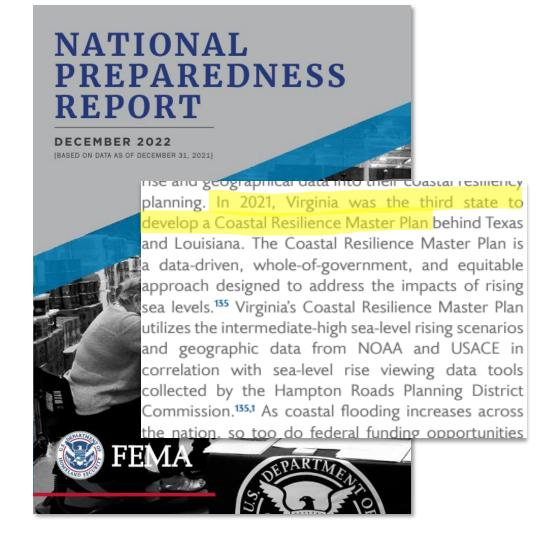


VIRGINIA COASTAL




How is the plan used?

- Provides a holistic overview of the flooding challenges and resilience opportunities in the easternmost part of Virginia.
- Used by state agencies, planning district commissions, and local governments as a flood resilience resource to support informed decision making.
- Highly visible document; referenced by federal partners like FEMA.



What's new with Phase II?

When released in December 2024, Phase II will:



Identify flood hazard exposure and impacts based on **all forms of flooding**, including coastal, rainfall-driven and riverine flooding.



Update the online inventory of **projects**, **initiatives**, **and funding** for flood resilience using info from active stakeholders.



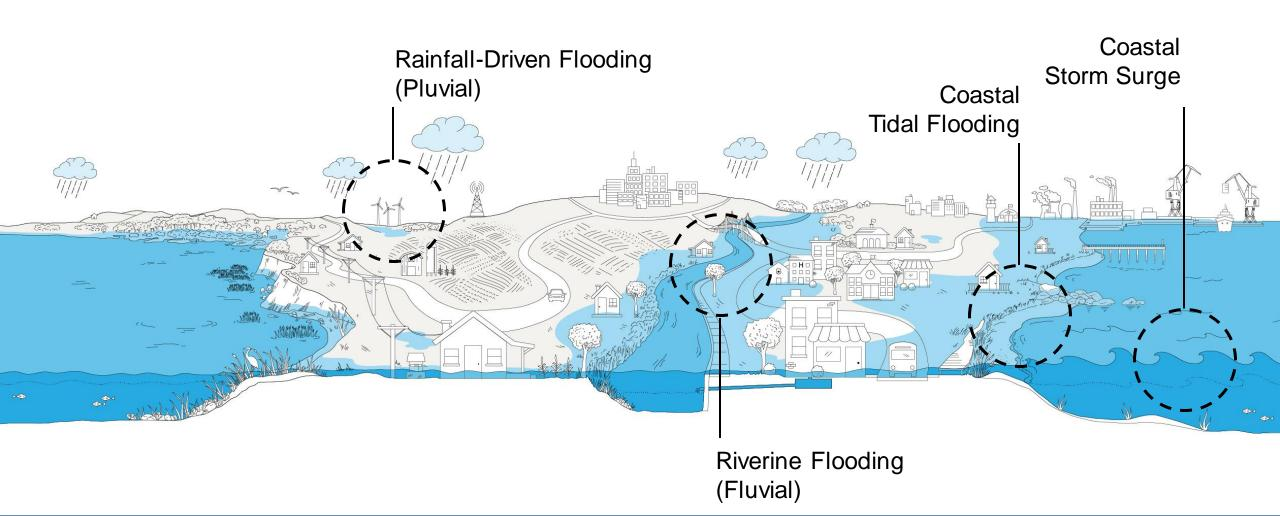
Document opportunities for continued improvement in flood hazard data, technical assistance, funding, engagement, and more.



Flood Hazard Exposure



Major Sources of Flooding





Flood Hazard Exposure for CRMP Phase II

Five planning scenarios:

Time Horizon	Reference/	Near Future (2030 – 2060)		Far Future (2060 – 2100)		
Risk Tolerance	Baseline	Moderate	Low	Moderate	Low	
Climate Change Projection	-	RCP 4.5 Median	RCP 4.5 90% CI	RCP 4.5 Median	RCP 4.5 90% CI	

To compare flood hazard sources, the plan will also identify which flood hazard(s) (coastal, rainfall-driven, or riverine) affect a location.

Three flood hazard sources:

- Coastal
 - CRMP Phase I data (NOAA 2017)
- Rainfall-driven (Pluvial)
 - CRMP Phase II data (Atlas 14 and MARISA)
- Riverine (Fluvial)
 - FEMA Flood Hazard Data



Coastal Flood Hazard Data

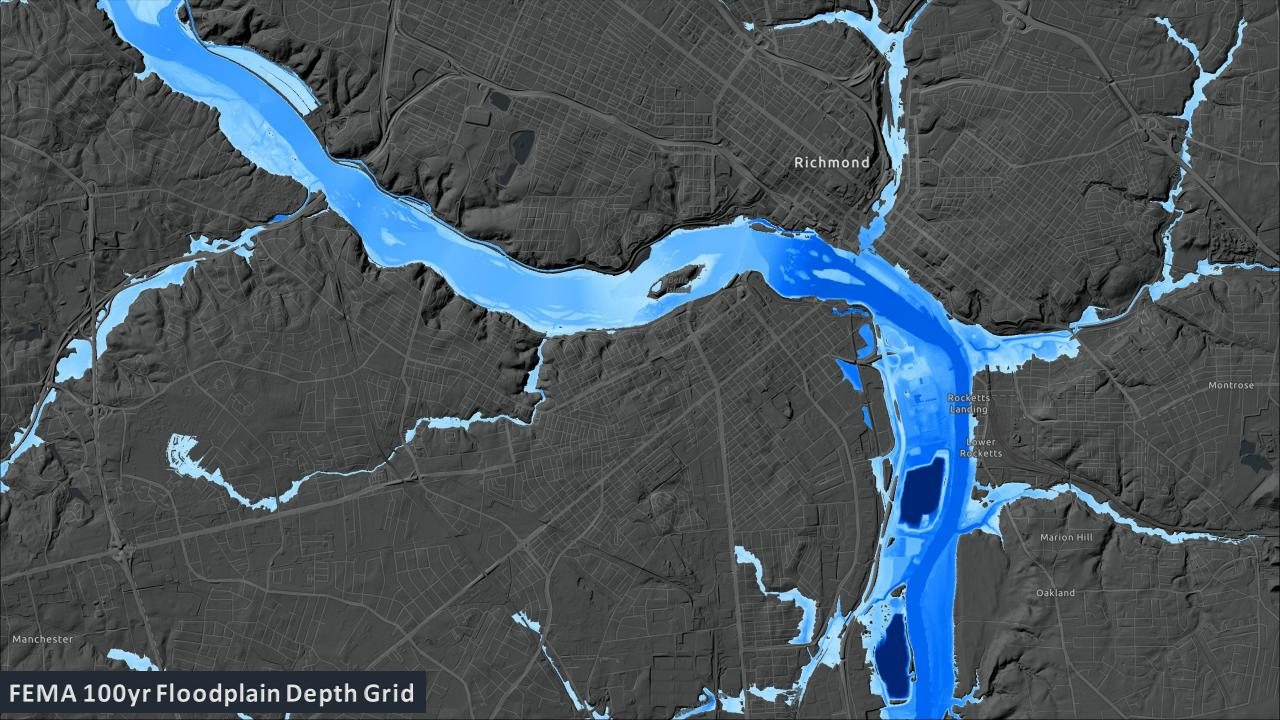


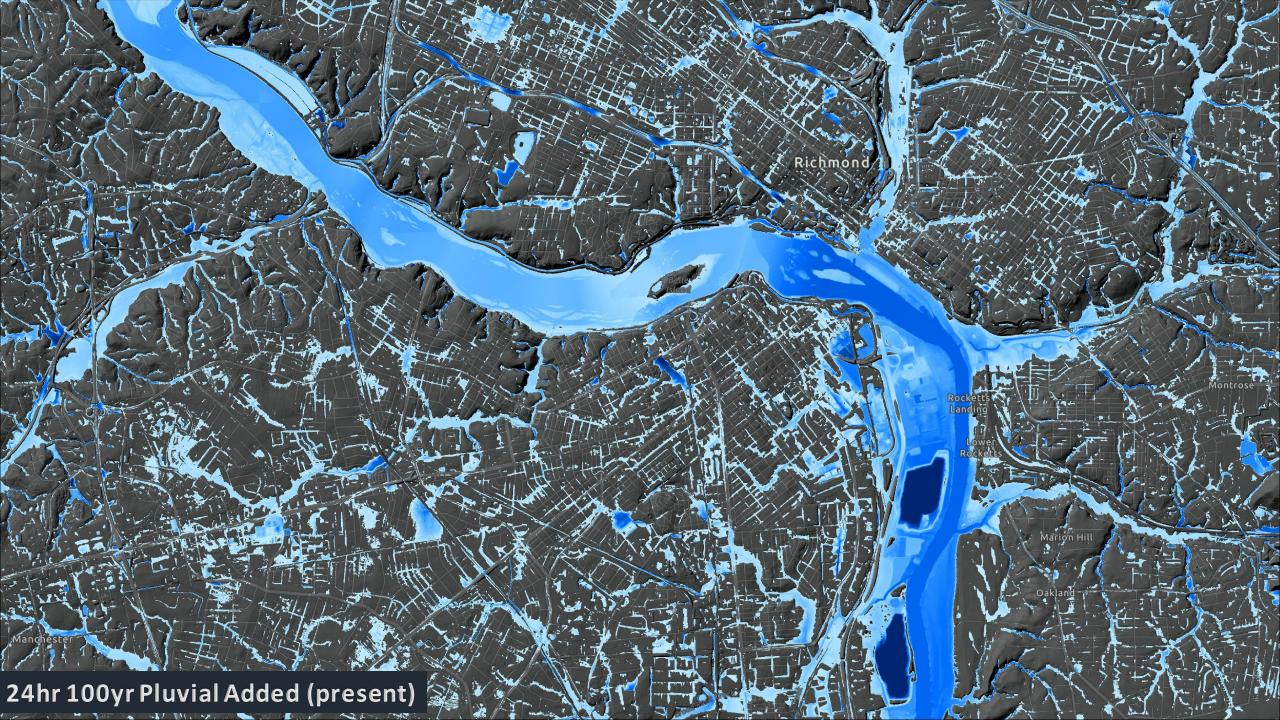
Products currently available:

- Graduated Floodplain
- Depth Grids
- Depth Grids with Wave Effects
- Water Surface Elevation

Recurrence Intervals/Tidal Level:

- Mean Low Water
- Mean High Water
- 1.5x Mean Tide Range
- Recurrence Intervals
 (Annual Exceedance
 Probabilities) shown at left.





Rainfall Driven (Pluvial) Flood Data

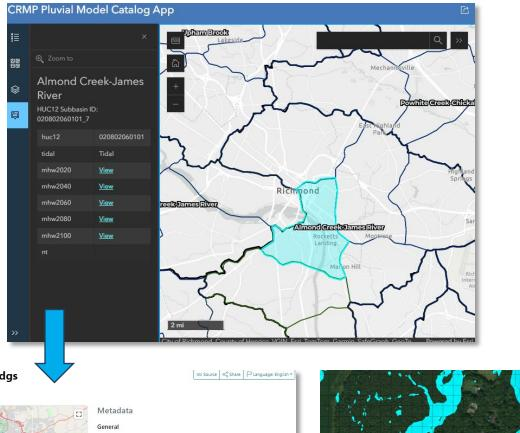
Developed by watershed:

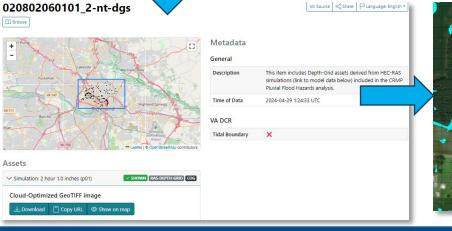
Sub-HUC 12 level

Downloads available: Model

Catalog Link

- Flood Engineering Models (HEC-RAS)
- GIS Raster Files (Depth Grids)
- Located under "Additional Resources" of STAC catalog









6/26/2024 17

Illustrative Examples of Data Integration Options







Potential area of ponding water in a large parking lot with no Stormwater BMP nearby

Deepest ponding location in a public park that is starting to form a natural wetland

Homes that may experience flooding, but are mapped outside the effective SFHA (2014)

Illustrative examples meant to demonstrate potential ways the DCR data could complement local knowledge and data.



Pluvial Models Use Case Guide

Purpose:

Promote the use of the publicly available models and data products by:

- Describing models and data benefits and limitations
- Illustrating potential end use cases

Gather feedback to inform the guide's development.

Upcoming Workshops:

Agenda

- Overview of pluvial models
- Questions
- Participant input: polling, discussion

Date Options

- Friday, 6/28: 12:30 1:30 p.m.
- Monday, 7/1: 2 3 p.m.
- Both dates will offer the same content.
- Virtual meetings.



Group Discussion:

Input on Phase II Products and Tools – Flood Hazard Exposure Models

- Do you think you might use the flood hazard exposure models?
 If so, how?
- How do you usually access data and tools like GIS layers, HEC-RAS models, engagement tools, etc.?

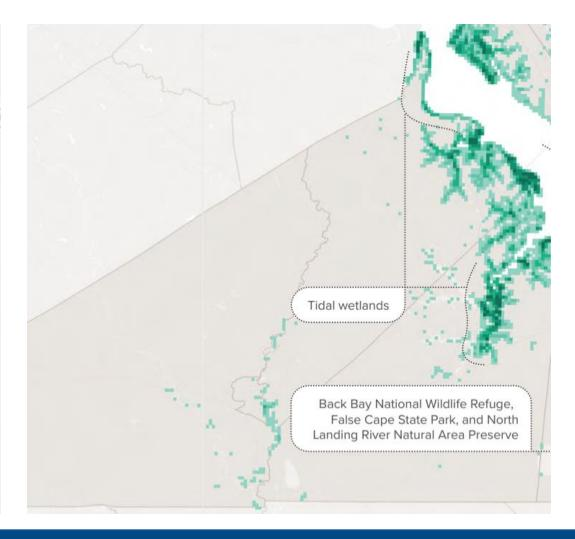


Flood Hazard Impact Assessment



Flood Hazard Impact Assessment

Tidal Wetlands	2020 Acres	2080 Acres	Change		
Hampton Roads PDC	40,600	2,940	- 93%		
Beaches and Dunes	2020 Acres	2080 Acres	Change		
Hampton Roads PDC	2,290	1,780	- 22%		
Upland Habitat	2020 Acres	2080 Acres	Change		
Hampton Roads PDC	109,200	65,400	- 40%		
Conserved Lands	2020 Acres	2080 Acres	Change		
Hampton Roads PDC	223,400	187,200	- 16%		
Differences in asset exposure numbers and percentage changes can be attributed to rounding for presentation. Percentage changes reflect exact exposure numbers.					





6/26/2024 22

Flood Hazard Impact Assessment

dcr.virginia.gov/crmp/ResilienceExplorer



county_name	metric	▼ units ▼	2060 mlw - ↓	2060 mhw ▼	2060 002 -	2060 005 -	2060 010	2060 025
Isle of Wight	Commercial Manufacturing	Count	49	43	30	1	4	4
Isle of Wight	Roads	Count	26	34	41	18	5	35
Southampton	Roads	Count	12	-	3	3	7	5
Southampton	Commercial Manufacturing	Count	5	-	1	3	1	4
Isle of Wight	Transportation Systems	Acres	5	-	1	-	-	-
Southampton	Transportation Systems	Acres	4	-	-	-	-	1
Franklin City	Roads	Count	3	-	1	-	-	-
Isle of Wight	Water_Waste_Wastewater	Count	2	4	8	3	1	3
Franklin City	Commercial Manufacturing	Count	2	-	1	-	-	-
Franklin City	Water_Waste_Wastewater	Count	1	-	-	-	-	-
Isle of Wight	Communication Systems	Count	1	-	-	-	-	-
Franklin City	Transportation Systems	Acres	1	-	-	-	-	-
Franklin City	Health Emergency Services	Count	-	-	-	-	-	-
Isle of Wight	Health Emergency Services	Count	-	-	-	-	-	-
Southampton	Health Emergency Services	Count	-	-	-	-	-	-
Franklin City	Government Facilities	Count	-	-	-	-	-	-
Isle of Wight	Government Facilities	Count	-	-	-	-	-	-
Southampton	Government Facilities	Count	-	-	-	-	-	-
Franklin City	Energy	Count	-	-	-	-	-	-
Isle of Wight	Energy	Count	-	1	4	-	-	-
Southampton	Energy	Count	-	-	-	1	-	-
Southampton	Water_Waste_Wastewater	Count	-	1	1	2	-	-
Franklin City	Communication Systems	Count	-	-	-	-	-	-
Southampton	Communication Systems	Count	-	-	-	-	-	-
Franklin City	Defense Facility Exposure	Acres	-	-	-	-	-	-
Isle of Wight	Defense Facility Exposure	Acres	-	-	-	-	-	-
Southampton	Defense Facility Exposure	Acres	-	-	-	-	-	-

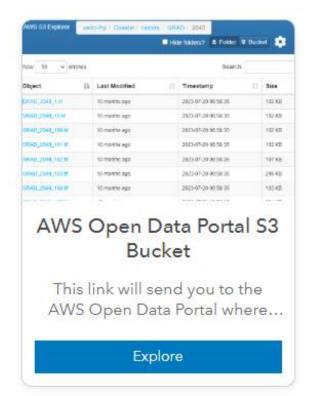


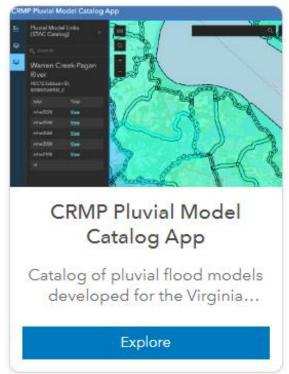
6/26/2024 23

Resilience Open Data Hub


Central location for all spatial data viewing and downloading

https://crmp-vdcr.hub.arcgis.com/











How might you use these tools?

Planning & Zoning

- Comprehensive planning
- Zoning and Future land use planning
- Rezoning and variances
- Siting and design guidelines

Emergency Management

- Hazard mitigation planning
- Critical infrastructure siting

Community Development

- Property acquisition
- Economic development priorities
- Projecting potential changes in tax revenue

Public Works

- Baseline flood hazard data inputs for H&H modeling
- Baseline flood hazard data for design standards

Parks, Environmental Management

- Restoration and conservation priorities
- Property acquisition
- Public access planning



Group Discussion:

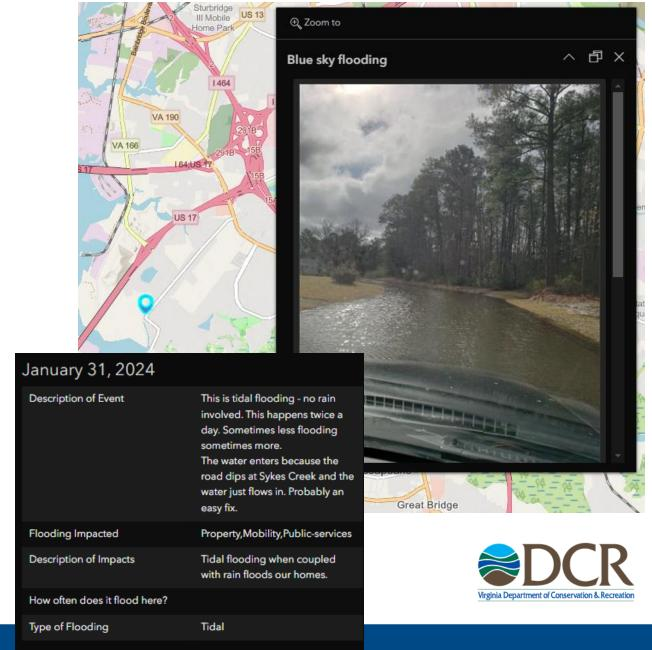
Input on Phase II Products and Tools – Flood Hazard Impact Assessment

- Do you think you might use the Flood Hazard Impact Assessment? If so, how?
- What assets are most important to include in a flood hazard impact assessment for your locality?



DCR Flood Story App

- www.dcr.virginia.gov/floodstory
- Publicly accessible online tool via Survey123
- Reviewed by staff before published
- Published flood stories appear in VFRIS
- DCR can share results back to local government staff



Created on 5/13/2024, 2:44 PM.

Group Discussion:

Input on Phase II Products and Tools – Flood Story App

- Do you think you might use the Flood Story App? If so, how?
- Do you have an existing map tool for collecting input on the locations of flooding from the public?



Group Discussion:

Barriers to Addressing Flooding Concerns

 Consider the barriers to addressing flooding challenges in your locality (e.g., financial, staff capacity, lack of data, etc.) and discuss as a group.



Projects, Initiatives and Funding



Projects and Initiatives in the Plan

Purpose:

- ✓ Create a record of flood resilience needs, including funding needs.
- ✓ Provide recommendations for grant and loan funding opportunities for known project needs.
- ✓ Support regional collaboration and knowledge sharing.
- ✓ Showcase resilience priorities and accomplishments.

What types of actions are included?

- Programs, studies, plans, or projects
- Led or supported by the government
- Primary purpose to address the impacts of flooding on people, the environment, or the economy

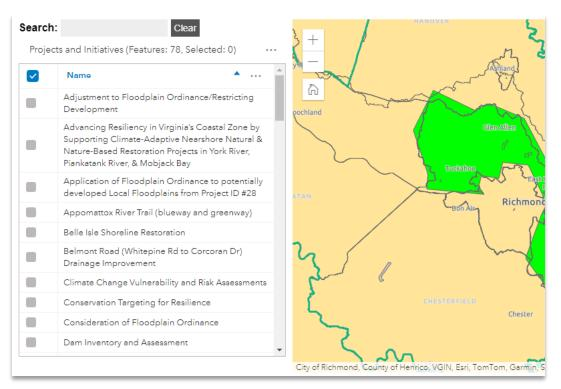


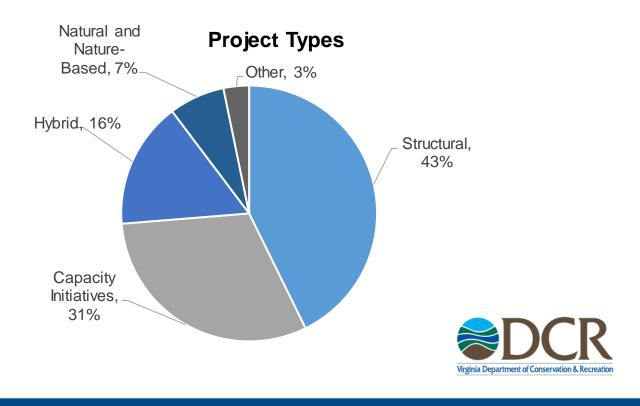
Projects and Initiatives in the Plan

Projects and Initiatives Inventory (Coastal Resilience Web Explorer)



Planned Resilience Actions Analysis (CRMP Phase II PDF Plan)





6/26/2024 32

Funding Database and Summary

Searchable Database

Search by Column: Name

VA Funding for Projects (Features: 97, Selected: 0)

Name •	Administering	Funding Source 💠 …	Funding Type 💠 …	Purp
Addressing the Impacts of Multiple Stressors on Shellfish Aquaculture Through Research/Industry Partnerships	National Oceanic and Atmospheric Administration (NOAA) Oceanic and Atmospheric Research	NOAA	Federal	Suppo addre multik priorit aquac persp shellfi applic
Building Resilience Against Climate Effects: Implementing and Evaluating Adaptation Strategies that Protect and Promote Human Health	National Center for Environmental Health	CDC	Federal	Suppo overa data c evalua to imp
Bureau of Indian Affairs (BIA) Tribal Climate Resilience Program	Department of Interior, Bureau of Indian Affairs (BIA), Trust Services, Tribal Climate Resilience Program	BIA	Federal	Suppo prepa of Ava or Pro
4				

Project to Funding Matching

Name: Belmont Road (Whitepine Rd to Corcoran Dr) Drainage Improvement This project will construct a multiple barrel box culvert and curve realignment on Belmont Road between Whitepine Road and Corcoran Drive to address routine flooding.



Location: Chesterfield County



Type: Structural - Utility Retrofit / Upgrades



Coastal Hazards Addressed: Stormwater



Flooding





Owner: Chesterfield County



Implementation Cost: \$4,500,000



The table and sections below summarize the funding sources and financing mechanisms identified by the Master Planr process to potentially support coastal resilience projects.



Funding Sources

Funding programs provide money to pay for specific project operating and/or capital costs. These programs can include grants and loans from federal and state agencies and private philanthropies.

VA Projects & Fundings (Features: 18, Selected: 0)

Funding Source Source	Administering Office	Cost Share 🔷	Award Max (\$) 💠	Purp
EPA	Environmental Protection Agency (EPA)	51%		Supp inves infras range proje which hurrie
USACE	U.S. Army Corps of Engineers (USACE), Norfolk District	Varies based on applicable project phase	10,000,000	Supp shore vege mate estua
	110 4 0 15			Supp



Existing Projects and Initiatives in the Inventory

Category	Owner	Project Name	Description	Purpose and Need
			Newsoms Housing and Drainage Improvements Project	
project	Southampton County	Siege Lane Pond	Phase 1	Stormwater Flooding
				Community
				Resilience, Economic
				Resilience,Funding
		Bypass Road	Southampton County Resilience Plan chapter of	Capacity,Planning
initiative	Southampton County	Stream Restoration	Comprehensive Plan	Capacity

6/26/2024 34

Group Discussion:

Review of the Coastal Resilience Web Explorer Projects and Initiatives

- 1. What other projects, programs, plans, or policies are you working on to address flooding in your community?
- 2. Please type in chat the following for any missing project/initiative for your locality:
 - I. Owner (locality)
 - II. Project name/description
 - III. Contact (name, title, phone, and email)



More Opportunities to be Involved

- Pluvial use case guide workshops
 - June 28th, July 1st
- Public webinars
 - September and December 2024
- Quarterly TAC meetings
 - September 18th and November 13th
- Public comment
 - Early 2025

DCR calendar:

https://www.dcr.virginia.gov/dam-safety-and-floodplains/dam-safety-and-floodplains-calendar





DCR Flood Resilience Funding Opportunities

Community Flood Preparedness Fund

- Grant manual public comment period open through July 17th.
 - Submit a public comment
- CFPF Round 5 application period scheduled to open this fall.

Resilient Virginia Revolving Loan Fund

- Available in two categories:
 - Non-Federal Match (for Federal grants and loans) \$5 million
 - Hazard Mitigation of Buildings \$7.5 million
- Applications accepted until June 30.



Community Rating System Training

Upcoming FEMA Virtual Workshops

Offering #1:

- August 20-21, 2024
- 9:00am
- Register Online

Offering #2:

- September 11-12, 2024
- 10:30am
- Register Online



Stay in Touch!

Office of Resilience Planning flood.resilience@dcr.virginia.gov

Sign up for our newsletter:

www.dcr.virginia.gov/signup

dcr.virginia.gov/resilience-planning



				Sensitive Data? (Limited Asset Data Released
Input Dataset	Source	Date Last Updated	Spatial Data Type	Publicly)
Above Ground LNG Storage Facilities	Homeland Infrastructure Foundation-Level Database (HIFLD), original source unclear United States Department of Transportation, Federal Aviation Administration-Aeronautical	12/15/2022	Points	
Airports	Information Services (Accessed via ArcGIS Hub)	11/30/2023	Points	
AM Transmissions Towers	Federal Communications Commission Licensing Database (accessed via HIFLD)	5/7/2022	Points	
Amtrak Stations	Virginia Department of Rail & Public Transportation (DRPT)		Points	
Bridges & Culverts	Virginia Department of Transportation (VDOT)	1/19/2024	Points	
Broadband Radio Service and Educational Broadband Service Transmitters	Federal Communications Commission (accessed via HIFLD)	11/23/2021	Points	
Bus Routes	Virginia Department of Rail & Public Transportation (DRPT)	3/1/2024	Lines	
Bus Stations	Virginia Department of Rail & Public Transportation (DRPT)	3/1/2024	Points	
Cellular Towers	Federal Communications Commission (accessed via HIFLD)	6/1/2022	Points	
Child Care Facilities	Virginia Department of Social Services (accessed via HIFLD)	12/8/2022	Points	
Conservation Lands	Virginia Department of Conservation and Recreation (DCR)	11/1/2023	Area Polygons	
Conservation Priority Area: Agriculture and Forestry	DCR Agriculture and Forestry (ConserveVA)	11/18/2021	Area Polygons	
Conservation Priority Area: Natural Habitat and Ecosystem Diversity	Natural Habitat and Ecosystem Diversity Exposure (ConserveVA) (DCR)	11/18/2021	Area Polygons	
Conservation Priority Areas: Protected Landscapes Resilience	DCR Protected Landscapes Resilience (ConserveVA)		Area Polygons	
Dams	Virginia Department of Conservation and Recreation (DCR)		Points	
Development Vulnerability Model	Virginia Department of Conservation and Recreation (DCR)	6/16/2022	Raster	
	. ,			
Emergency Medical Service Stations	Homeland Infrastructure Foundation-Level Database (HIFLD), original source unclear		Points	
Emergency Operations Centers	Virginia Department of Emergency Management (VDEM)		Points	
EPA Toxic Substance Control Act Facilities	United States Environmental Protection Agency (EPA)		Points	
FDIC Insured Banks	Federal Deposit Insurance Corporation (accessed via HIFLD)		Points	
Federal Real Property Public Dataset	U.S. General Services Administration	10/25/2023		
Federally-Owned Land	Chesapeake Bay Program's Federal Facilities Workgroup	1/1/2017		
Federally-Owned Land	BLM, DoD, USFS, USFWS, NPS, PADUS 2.1 (accessed via ESRI) U.S. Geological Survey, National Geospatial Technical Operations Center (Accessed via	7/7/2023	Area Polygons	
Fire Stations	HIFLD)	10/22/2023	Points	
FM Transmissions Towers	Federal Communications Commission (accessed via HIFLD)	9/18/2018	Points	
General Manufacturing Facilities	Industrial PinPointer database of manufacturing companies (accessed via HIFLD)	7/3/2023	Points	
Hazardous Waste Generators	U.S. Environmental Protection Agency (EPA) (accessed via VGIN)	11/18/2020	Points	
Higher Education Facilities	National Center for Education Statistics (accessed via HIFLD)	12/7/2022	Points	
Historic Resources	Virginia Department of Historic Resources (VDHR)		Area Polygons	Y
Hospitals	Oak Ridge National Laboratory (Accessed via HIFLD)		Points	
Hurricane Evacuation Routes	Virginia Department of Transportation (VDOT), VDOT	9/20/2023, 9/30/2023	Lines	Y
Industry-Specific Manufacturing	HIFLD Secure	3/15/2024	Point	Y
Land Cover Data	Chesapeake Conservancy and Virginia State	1/1/2018	Raster	
Land Mobile Broadcast Towers	Federal Communications Commission (accessed via HIFLD)	9/18/2021	Points	
Land Mobile Commercial Transmission Towers	Federal Communications Commission Licensing Database (accessed via HIFLD)	11/23/2021	Points	
Land Use Data	Chesapeake Conservancy	1/1/2018		
Local Law Enforcement Facilities	Oak Ridge National Laboratory (Accessed via HIFLD)	2/1/2021	Points	
Major State Government Buildings	Technigraphics Inc. (accessed via HIFLD)	10/19/2021	Points	
Microwave Service Towers	Federal Communications Commission (accessed via HIFLD)	8/23/2022	Points	
National Shelter System Facilities	Federal Emergency Management Agency (FEMA) (accessed via HIFLD)		Points	
Natural and Nature-Based Features	Virginia Institute of Marine Science (VIMS)		Area Polygons	
ivaturai anu ivature-daseu reatures	virginia institute oi ivianne science (viivis)	1/ 1/202 1	nica ruiyyuiis	

Nature Science Discovery hards Nature Science Recording Access books Virgina Department of Conservation and Recording (UCR) NOOM Marsh Migration NOOM Marsh Migration NOOM Program September of Program Department of Conservation and Recording (UCR) Pelapitar Transmission Theore Program Transmission Theore Program Transmission Theore Program Transmission Theore Program Transmission Transmission Program Transmission Theore Program Transmission Progr				
NDAA Kosen Nagostoro NOAA Paging Transmission Tovers Federal Communications Commission Licensing Database (accessed via HFLD) Photosum Poto Federal Communications Commission Licensing Database (accessed via HFLD) Photosum Replaced Test Pacillies Photosum Replaced Test Pacillies Proposition Personal Replaced Replaced (accessed via HFLD) Proposition Personal Replaced Test Pacillies Proposition Personal Replaced Replaced (accessed via HFLD) Proposition Personal Replaced Replaced Replaced (accessed via HFLD) Proposition Personal Replaced Replaced Replaced (accessed via HFLD) Proposition Replaced Replaced Replaced Replaced Replaced (accessed via HFLD) Proposition Replaced R	Natural Gas Receipt Delivery Points	Oak Ridge National Laboratory (accessed via HIFLD)	12/11/2023	Points
Paging Transcisson Towers Federal Communications Commission (accessed via HFLD) Petrolizari Ports Federal Communications Commission (accessed via HFLD) Petrolizari Registered Transcisson Vergina Disparament of Environmental Quality (DEQ) Vergina Disparament of Environmental Quality (DEQ) Population Registered Transcisson Progration Demographics American Communications Commission (accessed via HFLD) Adoption Transcisson Progration Demographics American Communications Commission (accessed via HFLD) Adoption Transcisson Progration Demographics American Communications Commission (accessed via HFLD) Adoption Transcisson Progration Demographics Progra	Nature Based Recreational Access Model	Virginia Department of Conservation and Recreation (DCR)	7/1/2021	Raster
Petroleum Pots Petroleum Pots Petroleum Pots Petroleum Pots Petroleum Registered Taos Recitates Petroleum Registered Taos Recitates Petroleum Registered Taos Recitates Petroleum Tenninals Petroleum Tenninal	NOAA Marsh Migration	NOAA	5/30/2023	Raster
Percelaum Registerest Tank Facilities Virginal Department of Environmental Quality (DEQ) 19/0024 Points Peculation Demographics Products Federal Communications Commission (spacesed via HIFLD) 4/5/0022 Points Pounts Pounts Pounts American Community Survey (ACS), US Census Bureau (from 2021 TIGER data) 7/20/20/23 Pot of Virginia Facilities Virgina Epotential Laboratory (spocessed via HIFLD) 9/21/20/23 Points Product Prints Product Prints Hobrisolation Statistics Health for Sensitive Hospital Laboratory (spocessed via HIFLD) 9/21/20/23 Points Hobrisolation Statistics Health for Sensitive Hospital Laboratory (spocessed via HIFLD) 19/21/20/23 Area Holypone Y Product Statistics Health for Sensitive Hospital Laboratory (spocessed via HIFLD) 19/21/20/23 Points Hobrisolation Statistics (accessed via HIFLD) 19/21/20/23 Points Public Retireposition Wendousses The Informational Association of Medigerated Wendousses (spocessed via HIFLD) 19/21/20/23 Points Public Water Supply Virgina Department of Retire Informational Association (Statistics) (accessed via HIFLD) 19/21/20/22 Points Public Water Supply Virgina Department of Rail and Public Transportation (DBPT) Lines Pacilia Virginal Department of Rail A Public Transportation (DBPT) Lines Railways Virginal Department of Rail A Public Transportation (DBPT) Lines Pacilia Virginal Department of Health (VDBI) 7/12/20/23 Points Points Virginal Department of Health (VDBI) 7/12/20/23 Points Vir	Paging Transmission Towers	Federal Communications Commission Licensing Database (accessed via HIFLD)	9/18/2021	Points
Pediciseum Terminaes Pediciseum Communicity Survey (ACS), US Census Bureaus (from 2221 TIGER data) 7/200023 Pediciseum Communicity Survey (ACS), US Census Bureaus (from 2221 TIGER data) 7/200023 Pediciseum Communicity Survey (ACS), US Census Bureaus (from 2221 TIGER data) 7/200023 Pediciseum Communicity Survey (ACS), US Census Bureaus (from 2221 TIGER data) 7/200023 Pediciseum Communicity Survey (ACS), US Census Bureaus (from 2221 TIGER data) 7/200023 Pediciseum Communicity Survey (ACS), US Census Bureaus (from 2221 TIGER data) 7/200023 Pediciseum Communicity Survey (ACS), US Census Bureaus (from 2221 TIGER data) 7/200023 Pediciseum Communicity Survey (ACS), US Census Bureaus (from 2221 TIGER data) 7/200023 Pediciseum Communicity Survey (ACS), US Census Bureaus (from 2221 TIGER data) 7/200023 Pediciseum Communicity Survey (ACS), US Census Bureaus (from 2221 TIGER data) 7/200023 Pediciseum Communicity Survey (ACS), US Census Bureaus (from 2221 TIGER data) 7/200023 Pediciseum Communicity Survey (ACS), US Census Bureaus (from 2221 TIGER data) 7/200023 Pediciseum Communicity Survey (ACS), US Census Bureaus (from 2221 TIGER data) 7/200023 Pediciseum Communicity Survey (ACS) 7/200023 Ped	Petroleum Ports	Federal Communications Commission (accessed via HIFLD)	1/8/2022	Points
Papulation Demographics American Community Survey (ACS), US Census Runaus (from 221 TIGER state) Put of Virginia Facilities Virginia Committed Community Survey (ACS), US Census Runaus (from 221 TIGER state) Provided Survey (ACS), US Census Runaus (from 222 TIGER state) Provided Survey (ACS), US Census Runaus (from 222 TIGER state) Provided Survey (ACS), US Census Runaus (from 222 TIGER state) Provided Survey (ACS), US Census Runaus (from 222 TIGER state) Provided Survey (ACS), US Census Runaus (from 222 TIGER state) Provided Survey (ACS), US Census Runaus (from 222 TIGER state) Provided Survey (ACS), US Census Runaus (from 222 TIGER state) Provided Survey (ACS), US Census Runaus (from 222 TIGER state) Provided Survey (ACS), US Census Runaus (from 222 TIGER state) Provided Survey (ACS), US Census Runaus (from 222 TIGER state) Provided Survey (ACS), US Census Runaus (from 222 TIGER state) Provided Survey (ACS), US Census Runaus (from 222 TIGER state) Provided Survey (ACS), US Census Runaus (from 222 TIGER state) Provided Survey (ACS), US Census Runaus (from 222 TIGER state) Provided Survey (ACS), US Census Runaus (from 222 TIGER state) Provide Survey (ACS), US Census Runaus (from 222 TIGER state) Provide Survey (ACS), US Census Runaus (from 222 TIGER state) Provide Survey (ACS), US Census Runaus (from 222 TIGER state) Provide Survey (ACS), US Census Runaus (from 222 TIGER state) Provided Construction (ACC) Provided Survey (ACS), US Census Runaus (from 222 TIGER state) Provided Construction (ACC) Provided Construction (Petroleum Registered Tank Facilities	Virginia Department of Environmental Quality (DEQ)	1/9/2024	Points
Port of Virginia Fazilities. Virginia Fazilities. Virginia Fazilities. Virginia Fazilities. Virginia Fazilities. Virginia Fazilities. Oak Röge Natorial Laboratory (accessed via HFLD) Porters Porters Porters Area Polygonia Y Porters Area Polygonia Y Porters Provides Schools National Center for Education Statistics (accessed via HFLD) Public Refrigerated Warehouses The International Association of Refrigerated Warehouses (accessed via HFLD) Public Refrigerated Warehouses The International Association of Refrigerated Warehouses (accessed via HFLD) Public Refrigerated Warehouses The International Association of Refrigerated Warehouses (accessed via HFLD) Public Refrigerated Warehouses The International Association of Refrigerated Warehouses (accessed via HFLD) Public Refrigerated Warehouses The International Association of Refrigerated Warehouses (accessed via HFLD) Public Refrigerated Warehouses The International Association of Refrigerated Warehouses (accessed via HFLD) Public Refrigerated Warehouses Public Refrigerated Warehouses The International Association of Refrigerated Warehouses (accessed via HFLD) 1277,0022 Points Points Y Virginia Department of Refrigerated Warehouses (accessed via HFLD) Points Y Virginia Department of Transportation (DRPT) Virginia Department of Transportation (VDDT) Virginia Department of Transportation (VDDT) Virginia Department of Transportation (VDDT) Virginia Department of Conservation and Recreation (DCR) Points Points Virginia Department of Conservation and Recreation (DCR) Points Virginia Department of Conservation and Recreation (DCR) Virginia Department of Conservation (VDDT) Virginia Department of Transportation (VDDT) Virginia De	Petroleum Terminals	Federal Communications Commission (accessed via HIFLD)	4/5/2022	Points
Power Plants Onk Ridge National Laboratory (accessed via HFLD) 9/21/2023 Points President Suitable Habitat for Sensitive Species High-resolution Predicted Suitable Habitat Summary (non-public dataset); (DCR) 12/5/2023 Area Polygons V Private Schools National Centre for Education Statistics (accessed via HFLD) 104/2022 Points Public Refrigerated Wavehouses The International Association of Refrigerated Wavehouses (accessed via HFLD) 17/5/2023 Points Public Schools National Centre for Education Statistics (accessed via HFLD) 17/7/2022 Points Public Schools National Centre for Education Statistics (accessed via HFLD) 17/7/2022 Points Public Schools National Centre for Education Statistics (accessed via HFLD) 17/7/2022 Points Public Schools Virginia Department of Habitat (DPH) 7/14/2016 Points V Nitropia Department of Habitat (DPH) 7/14/2016 Points V Nitropia Department of Rall & Public Transportation (DRPT) Schools Virginia Department of Rall & Public Transportation (DRPT) Lines Readway Centrollines Virginia Department of Transportation (VDDT) 3/22/2023 Points Virginia Department of Transportation (VDDT) 1/12/2024 Lines Virginia Department of Habitatin (VDH) Points Social Visherability Index Virginia Department of Conservation and Recreation (DCR) 1/12/2024 Lines Virginia Department of Centre Schools (DCR) 1/12/2023 Points State Building Inventory Virginia Department of Centre Schools (DCR) 1/12/2023 Points Virginia Department of Central Schools (DCR) 1/12/2023 Statutive Polygons V Nignia Department of Central Schools (DCR) 1/12/2022 Points Virginia Department of Central Schools (DCR) 1/12	Population Demographics	American Community Survey (ACS), US Census Bureau (from 2021 TIGER data)	7/20/2023	
Protection Substate Habitati for Sensitive High-resolution Predicted Suitable Habitati Summary (non-public dataset); (PCR) 1297,2023 Area Polygons Y species Schools National Center for Education Statistics (accessed via HFLD) 104/2023 Points Public Refrigerated Warehouses The International Association of Refrigerated Warehouses (accessed via HFLD) 7,570223 Points Public Schools National Center for Education Refrigerated Warehouses (accessed via HFLD) 7,570223 Points Public Schools National Center for Education Statistics (accessed via HFLD) 7,114/2016 Points Y Wignis Department of Health (VDH) 7,114/2016 Points Y Wignis Department of Rail & Public Transportation (RPT) S117/2022 Points Public Water Supply Virginia Department of Rail & Public Transportation (RPT) Lines Virginia Department of Rail & Public Transportation (RPT) Lines Virginia Department of Tomasportation (VDOT) 3,727/2023 Points Virginia Coopraphic Information Network (VCIN), Virginia Department of Transportation (VOOT) 1,712/2024 Lines Virginia Department of Tomasportation (VOOT) 1,712/2024 Lines Virginia Department of Department of Tomasportation (VOOT) 1,712/2023 Points Virginia Department of Department of Department of Tomasportation (VOOT) 1,712/2023 Points Virginia Department of Departme	Port of Virginia Facilities	Virginia Economic Development Partnership (VEDP)	10/22/2022	Points
Species	Power Plants	Oak Ridge National Laboratory (accessed via HIFLD)	9/21/2023	Points
Public Refrigerated Warnhouses The International Association of Refrigerated Warnhouses (accessed via HIFLD) 7,52023 Points National Center for Education Statistics (accessed via HIFLD) 7,14/2016 Points Y Railroad Crossings Virginia Department of Rail & Public Transportation (DRPT) Road Intersections Virginia Department of Rail & Public Transportation (DRPT) Road Intersections Virginia Department of Transportation (DRPT) Virginia Department of Transportation (DRPT) Roadway Centerlines Virginia Department of Transportation (DRPT) Virginia Department of Transportation Virginia Department of Conservation and Recreation (DCR) Points Virginia Department of Conservation and Recreation (DCR) Virginia Department of Conservation and Recreation (DCR) Virginia Department of Conservation and Recreation (DCR) Virginia Department of General Services (DGS) Virginia Department of Gene		High-resolution Predicted Suitable Habitat Summary (non-public dataset); (DCR)	12/5/2023	Area Polygons Y
Public Schools National Center for Education Statistics (accessed via HIFLD) 12772022 Points Public Water Supply Virginia Department of Health (VDH) 71142016 Points Y Railroad Crossings Virginia Department of Rail and Public Transportation (DRPT) 5112020 Points Road Intersections Virginia Department of Rail and Public Transportation (DRPT) Lines Road Intersections Virginia Department of Transportation (DRPT) 3227023 Points Virginia Department of Transportation (VDT) 3227023 Points Virginia Department of Health (VDH) Points Septic Systems Virginia Department of Health (VDH) Points Sopitic Systems Virginia Department of Health (VDH) Points Social Vulnerability Index Virginia Department of Conservation and Recreation (DCR) 10182023 Points State Building Inventory Virginia Department of Environmental Quality (DEQ) 71127023 Points State Building Inventory Virginia Department of General Services (DGS) Structures (Lightbox/HFLD) Lightbox/HSIN (accessed via HIFLD Secure) 711570223 Structure Polygons Y Supplemental Colleges National Center for Education Statistics (accessed via HIFLD) 127772022 Points Tribal-Owned Lands United States Census Bureau 111110223 Area Polygons TV Analog Transmitters Federal Communications Commission (accessed via HIFLD) 121767023 Points U.S. Army Corps of Engineers (USACE) (USACE (accessed via HIFLD) 121767023 Points VODT Average Daily Traffic (ADT) Virginia Department of Transportation (VDOT) 121767022 Points VIGIN Building Foolprint Data (Phase I) Virginia Department of Transportation (VDOT) 4/17/2022 Points	Private Schools	National Center for Education Statistics (accessed via HIFLD)	10/4/2023	Points
Public Water Supply Virginia Department of Health (VDH) 7/14/2016 Points Y Railroad Crossings Virginia Department of Rail and Public Transportation (DRPT) 5/1/2020 Point Railways Virginia Department of Rail & Public Transportation (DRPT) Lines Road Intersections Virginia Department of Rail & Public Transportation (VDDT) 3/22/2023 Points Roadway Centerlines Virginia Department of Transportation (VDDT) 3/22/2023 Points Roadway Centerlines Virginia Department of Health (VDH) Points Sopiic Systems Virginia Department of Conservation and Recreation (DCR) 10/18/2023 Solid Waste Facilities Virginia Department of Conservation and Recreation (DCR) 10/18/2023 Points State Building Inventory Wirginia Department of General Services (DGS) Structures (LightboxHiFLD) LightboxHiFLD) LightboxHiFLD Secure 7/20/2023 Points Y Substations HIFLD Secure 7/20/2023 Points Y Supplemental Colleges National Center for Education Statistics (accessed via HIFLD) 12/7/2022 Points Tibal-Owned Lands United States Census Bureau 11/11/2023 Area Polygons TV Analog Transmitters Federal Communications Commission (accessed via HIFLD) 12/18/2023 Points U.S. Army Corps of Engineers (USACE) Offices USACE) USACE (accessed via HIFLD) 12/18/2023 Points VODT Average Daily Traffic (ADT) Virginia Department of Transportation (VDOT) 2/3/2024 Line VGIN Building Footprint Data (Phase I) Virginia Department of Transportation (VDOT) 4/17/2022 Points Volta Roadway Centerlines Virginia Department of Transportation (VDOT) 4/17/2022 Points Valuetewater Treatment Facilities United States Environmental Protection Agency (EPA) (accessed via HIFLD) 4/17/2022 Points	Public Refrigerated Warehouses	The International Association of Refrigerated Warehouses (accessed via HIFLD)	7/5/2023	Points
Raliroad Crossings Virginia Department of Rail and Public Transportation (DRPT) 5/12020 Point Lines Railways Virginia Department of Rail & Public Transportation (DRPT) Lines Road Intersections Virginia Department of Transportation (VDOT) 3/22/2023 Points Roadway Centerlines Virginia Geographic Information Network (VGIN): Virginia Department of Transportation (VDOT) 1/12/2024 Lines Septic Systems Virginia Department of Health (VDH) Points Social Vulnerability Index Virginia Department of Environmental Quality (DEQ) 10/18/2023 Points Solid Waste Facilities Virginia Department of Environmental Quality (DEQ) 7/12/2023 Points State Building Inventory Virginia Department of General Services (DGS) Structures (Lightboo/HFLD) Lightbox/HSIN (accessed via HIFLD Secure) 7/15/2023 Structure Polygons Y Substations HIFLD Secure 7/20/2023 Points Y Supplemental Colleges National Center for Education Statistics (accessed via HIFLD) 1/27/2022 Points Tribal-Owned Lands United States Census Bureau 1/1/11/2023 Area Polygons TV Analog Transmitters Federal Communications Commission (accessed via HIFLD) 1/2/18/2023 Points U.S. Army Corps of Engineers (USACE) Virginia Department of Transportation (VDOT) 2/3/2024 Line VDOT Average Daily Traffic (ADT) Virginia Department of Transportation (VDOT) 4/17/2022 Points VIrginia Department of Transportation (VDOT) 4/17/2024 Polygon Valvetwater Treatment Facilities United States Environmental Protection Agency (EPA) (accessed via HIFLD) 4/17/2022 Points	Public Schools	National Center for Education Statistics (accessed via HIFLD)	12/7/2022	Points
Railways Virginia Department of Rail & Public Transportation (DRPT) Road Intersections Virginia Department of Transportation (VDOT) Virginia Geographic Information Network (VGIN); Virginia Department of Transportation (VDOT) Intersections Virginia Geographic Information Network (VGIN); Virginia Department of Transportation (VDOT) Intersections Virginia Department of Health (VDH) Social Vulnerability Index Virginia Department of Conservation and Recreation (DCR) Intersections Virginia Department of Environmental Quality (DEQ) 7/12/2023 Points State Building Inventory Virginia Department of General Services (DGS) Structures (Lightbox/HFLD) Lightbox/HSIN (accessed via HIFLD Secure) 7/15/2023 Structure Polygons Y Substations HIFLD Secure 7/20/2023 Points Y Supplemental Colleges National Center for Education Statistics (accessed via HIFLD) 12/77/2022 Points Tribal-Owned Lands United States Census Bureau 11/11/2023 Area Polygons TV Analog Transmitters Federal Communications Commission (accessed via HIFLD) 12/18/2021 Points USACE (accessed via HIFLD) 12/18/2023 Points Virginia Department of Transportation (VDOT) 2/3/2024 Line Virginia Department of Transportation (VDOT) Virginia Department of Transportation	Public Water Supply	Virginia Department of Health (VDH)	7/14/2016	Points Y
Road Intersections Virginia Department of Transportation (VDOT) 3/22/2023 Points Virginia Geographic Information Network (VGIN); Virginia Department of Transportation (VDOT) 1/12/2024 Lines Septic Systems Virginia Department of Health (VDH) Points Social Vulnerability Index Virginia Department of Conservation and Recreation (DCR) 10/18/2023 Solid Waste Facilities Virginia Department of Environmental Quality (DEQ) 7/12/2023 Points State Bullding Inventory Virginia Department of General Services (DGS) Structures (Lightbox/HIFLD) Lightbox/HSIN (accessed via HIFLD Secure) 7/15/2023 Points Y Substations HIFLD Secure 7/20/2023 Points Y Supplemental Colleges National Center for Education Statistics (accessed via HIFLD) 1/27/2022 Points Tribal-Owned Lands United States Census Bureau 1/1/11/2023 Area Polygons TV Analog Transmitters Federal Communications Commission (accessed via HIFLD) 1/2/16/2021 Points U.S. Army Corps of Engineers (USACE) Offices USACE (accessed via HIFLD) 1/2/18/2023 Points VODT Average Daily Traffic (ADT) Virginia Department of Transportation (VDOT) 3/11/2024 Line VGIN Bullding Footprint Data (Phase I) Virginia Geographic Information Network (VGIN) Wastewater Treatment Facilities United States Environmental Protection Agency (EPA) (accessed via HIFLD) 4/17/2022 Points	Railroad Crossings	Virginia Department of Rail and Public Transportation (DRPT)	5/1/2020	Point
Roadway Centertines Virginia Geographic Information Network (VGIN); Virginia Department of Transportation (VDOT)	Railways	Virginia Department of Rail & Public Transportation (DRPT)		Lines
Septic Systems Virginia Department of Health (VDH) Points	Road Intersections	Virginia Department of Transportation (VDOT)	3/22/2023	Points
Social Vulnerability Index Virginia Department of Conservation and Recreation (DCR) 10/18/2023 Points State Building Inventory Virginia Department of Environmental Quality (DEQ) 7/12/2023 Points State Building Inventory Virginia Department of General Services (DGS) Structures (Lightbox/HIFLD) Lightbox/HSIN (accessed via HIFLD Secure) 7/15/2023 Structure Polygons Y Substations HIFLD Secure 7/20/2023 Points Y Supplemental Colleges National Center for Education Statistics (accessed via HIFLD) 12/77/2022 Points Tribal-Owned Lands United States Census Bureau 11/11/2023 Area Polygons TV Analog Transmitters Federal Communications Commission (accessed via HIFLD) 12/16/2021 Points U.S. Army Corps of Engineers (USACE) Offices USACE (accessed via HIFLD) 12/18/2023 Points VDOT Average Daily Traffic (ADT) Virginia Department of Transportation (VDOT) 2/3/2024 Line VGIN Building Footprint Data (Phase I) Virginia Geographic Information Network (VGIN) Polygon Wastewater Treatment Facilities United States Environmental Protection Agency (EPA) (accessed via HIFLD) 4/17/2022 Points	Roadway Centerlines		1/12/2024	Lines
Solid Waste Facilities Virginia Department of Environmental Quality (DEQ) 7/12/2023 Points State Building Inventory Virginia Department of General Services (DGS) Structures (Lightbox/HIFLD) Lightbox/HSIN (accessed via HIFLD Secure) 7/15/2023 Structure Polygons Y Substations HIFLD Secure 7/20/2023 Points Y Supplemental Colleges National Center for Education Statistics (accessed via HIFLD) 12/7/2022 Points Tribal-Owned Lands United States Census Bureau 11/11/2023 Area Polygons TV Analog Transmitters Federal Communications Commission (accessed via HIFLD) 12/16/2021 Points U.S. Army Corps of Engineers (USACE) Offices USACE (accessed via HIFLD) 12/18/2023 Points VDOT Average Daily Traffic (ADT) Virginia Department of Transportation (VDOT) 2/3/2024 Line VDOT Roadway Centerlines Virginia Department of Transportation (VDOT) 3/11/2024 Line VGIN Building Footprint Data (Phase I) Virginia Geographic Information Network (VGIN) Wastewater Treatment Facilities United States Environmental Protection Agency (EPA) (accessed via HIFLD) 4/17/2022 Points	Septic Systems	Virginia Department of Health (VDH)		Points
State Building Inventory Virginia Department of General Services (DGS) Structures (Lightbox/HIFLD) Lightbox/HSIN (accessed via HIFLD Secure) 7/15/2023 Structure Polygons Y Substations HIFLD Secure 7/20/2023 Points Y Supplemental Colleges National Center for Education Statistics (accessed via HIFLD) 12/7/2022 Points Tribal-Owned Lands United States Census Bureau 11/11/2023 Area Polygons TV Analog Transmitters Federal Communications Commission (accessed via HIFLD) 12/16/2021 Points U.S. Army Corps of Engineers (USACE) Offices USACE (accessed via HIFLD) 12/18/2023 Points VDOT Average Daily Traffic (ADT) Virginia Department of Transportation (VDOT) 2/3/2024 Line VDOT Roadway Centerlines Virginia Department of Transportation (VDOT) 3/11/2024 Line VGIN Building Footprint Data (Phase I) Virginia Geographic Information Network (VGIN) Wastewater Treatment Facilities United States Environmental Protection Agency (EPA) (accessed via HIFLD) 4/17/2022 Points	Social Vulnerability Index	Virginia Department of Conservation and Recreation (DCR)	10/18/2023	
Structures (Lightbox/HIFLD) Lightbox/HSIN (accessed via HIFLD Secure) 7/15/2023 Structure Polygons Y Substations HIFLD Secure 7/20/2023 Points Y Supplemental Colleges National Center for Education Statistics (accessed via HIFLD) 12/7/2022 Points Tribal-Owned Lands United States Census Bureau 11/11/2023 Area Polygons TV Analog Transmitters Federal Communications Commission (accessed via HIFLD) 12/16/2021 Points U.S. Army Corps of Engineers (USACE) Offices USACE (accessed via HIFLD) VDOT Average Daily Traffic (ADT) Virginia Department of Transportation (VDOT) VDOT Roadway Centerlines Virginia Geographic Information Network (VGIN) Wastewater Treatment Facilities United States Environmental Protection Agency (EPA) (accessed via HIFLD) 4/17/2022 Points Area Polygons 12/16/2021 Points Line VBIN Building Footprint Data (Phase I) Virginia Geographic Information Network (VGIN) Wastewater Treatment Facilities United States Environmental Protection Agency (EPA) (accessed via HIFLD) 4/17/2022 Points	Solid Waste Facilities	Virginia Department of Environmental Quality (DEQ)	7/12/2023	Points
Substations HIFLD Secure 7/20/2023 Points Y Supplemental Colleges National Center for Education Statistics (accessed via HIFLD) 12/7/2022 Points Tribal-Owned Lands United States Census Bureau 11/11/2023 Area Polygons TV Analog Transmitters Federal Communications Commission (accessed via HIFLD) 12/16/2021 Points U.S. Army Corps of Engineers (USACE) Offices USACE (accessed via HIFLD) 12/18/2023 Points VDOT Average Daily Traffic (ADT) Virginia Department of Transportation (VDOT) 2/3/2024 Line VDOT Roadway Centerlines Virginia Department of Transportation (VDOT) 3/11/2024 Line VGIN Building Footprint Data (Phase I) Virginia Geographic Information Network (VGIN) Polygon Wastewater Treatment Facilities United States Environmental Protection Agency (EPA) (accessed via HIFLD) 4/17/2022 Points	State Building Inventory	Virginia Department of General Services (DGS)		
Supplemental Colleges National Center for Education Statistics (accessed via HIFLD) 12/7/2022 Points Tribal-Owned Lands United States Census Bureau 11/11/2023 Area Polygons TV Analog Transmitters Federal Communications Commission (accessed via HIFLD) 12/16/2021 Points U.S. Army Corps of Engineers (USACE) Offices USACE (accessed via HIFLD) 12/18/2023 Points VDOT Average Daily Traffic (ADT) Virginia Department of Transportation (VDOT) VOOT Roadway Centerlines Virginia Department of Transportation (VDOT) Virginia Geographic Information Network (VGIN) Wastewater Treatment Facilities United States Environmental Protection Agency (EPA) (accessed via HIFLD) 4/17/2022 Points 12/16/2021 Points	Structures (Lightbox/HIFLD)	Lightbox/HSIN (accessed via HIFLD Secure)	7/15/2023	Structure Polygons Y
Tribal-Owned Lands United States Census Bureau 11/11/2023 Area Polygons TV Analog Transmitters Federal Communications Commission (accessed via HIFLD) 12/16/2021 Points U.S. Army Corps of Engineers (USACE) Offices USACE (accessed via HIFLD) 12/18/2023 Points VDOT Average Daily Traffic (ADT) Virginia Department of Transportation (VDOT) 2/3/2024 Line VDOT Roadway Centerlines Virginia Department of Transportation (VDOT) 3/11/2024 Line VGIN Building Footprint Data (Phase I) Virginia Geographic Information Network (VGIN) Wastewater Treatment Facilities United States Environmental Protection Agency (EPA) (accessed via HIFLD) 4/17/2022 Points	Substations	HIFLD Secure	7/20/2023	Points Y
TV Analog Transmitters Federal Communications Commission (accessed via HIFLD) U.S. Army Corps of Engineers (USACE) Offices USACE (accessed via HIFLD) 12/18/2023 Points VDOT Average Daily Traffic (ADT) Virginia Department of Transportation (VDOT) Virginia Department of Transportation (VDOT) Virginia Department of Transportation (VDOT) Virginia Geographic Information Network (VGIN) Wastewater Treatment Facilities United States Environmental Protection Agency (EPA) (accessed via HIFLD) 4/17/2022 Points	Supplemental Colleges	National Center for Education Statistics (accessed via HIFLD)	12/7/2022	Points
U.S. Army Corps of Engineers (USACE) Offices USACE (accessed via HIFLD) Virginia Department of Transportation (VDOT) VDOT Roadway Centerlines Virginia Department of Transportation (VDOT) Virginia Department of Transportation (VDOT) VGIN Building Footprint Data (Phase I) Virginia Geographic Information Network (VGIN) Wastewater Treatment Facilities United States Environmental Protection Agency (EPA) (accessed via HIFLD) 4/17/2022 Points	Tribal-Owned Lands	United States Census Bureau	11/11/2023	Area Polygons
Offices USACE (accessed via HIFLD) 12/18/2023 Points VDOT Average Daily Traffic (ADT) Virginia Department of Transportation (VDOT) 2/3/2024 Line VDOT Roadway Centerlines Virginia Department of Transportation (VDOT) 3/11/2024 Line VGIN Building Footprint Data (Phase I) Virginia Geographic Information Network (VGIN) Polygon Wastewater Treatment Facilities United States Environmental Protection Agency (EPA) (accessed via HIFLD) 4/17/2022 Points	TV Analog Transmitters	Federal Communications Commission (accessed via HIFLD)	12/16/2021	Points
VDOT Roadway Centerlines Virginia Department of Transportation (VDOT) VGIN Building Footprint Data (Phase I) Virginia Geographic Information Network (VGIN) Wastewater Treatment Facilities United States Environmental Protection Agency (EPA) (accessed via HIFLD) 4/17/2022 Points		USACE (accessed via HIFLD)	12/18/2023	Points
VGIN Building Footprint Data (Phase I) Virginia Geographic Information Network (VGIN) Wastewater Treatment Facilities United States Environmental Protection Agency (EPA) (accessed via HIFLD) 4/17/2022 Points	VDOT Average Daily Traffic (ADT)	Virginia Department of Transportation (VDOT)	2/3/2024	Line
Wastewater Treatment Facilities United States Environmental Protection Agency (EPA) (accessed via HIFLD) 4/17/2022 Points	VDOT Roadway Centerlines	Virginia Department of Transportation (VDOT)	3/11/2024	Line
	VGIN Building Footprint Data (Phase I)	Virginia Geographic Information Network (VGIN)		Polygon
Watershed Impact Model Virginia Department of Conservation and Recreation (DCR) 6/7/2022 Raster	Wastewater Treatment Facilities	United States Environmental Protection Agency (EPA) (accessed via HIFLD)	4/17/2022	Points
	Watershed Impact Model	Virginia Department of Conservation and Recreation (DCR)	6/7/2022	Raster